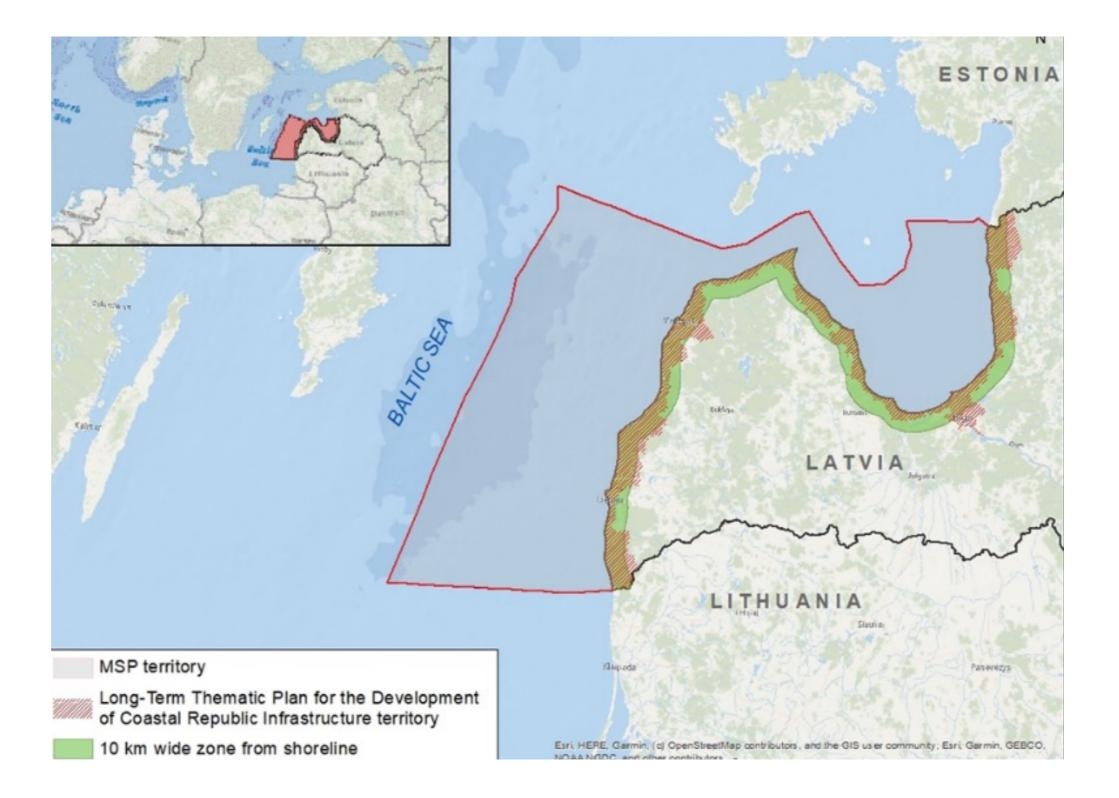




LATVIA'S MARITIME AND COASTAL SPATIAL PLANNING

Forests Agroecosystems ** Heath and grasslands V Urban ĦA Wetlands N \sim **Rivers and lakes** Marine ecosystems



Interim evaluation and updating of the Latvian National Maritime Spatial Plan until 2030 (MSP of Latvia) and of the Long Term Thematic Plan on Coastal Public

N TOPICS

Infrastructure Development (Coastal Plan)



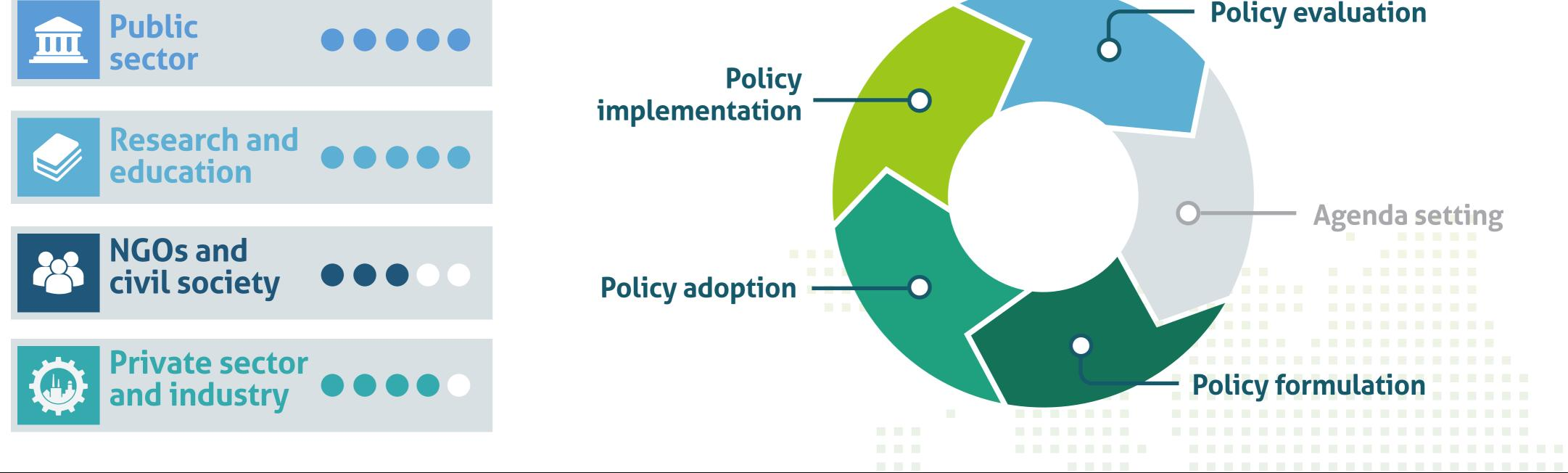
Updating of MAES information on marine and coastal ecosystems

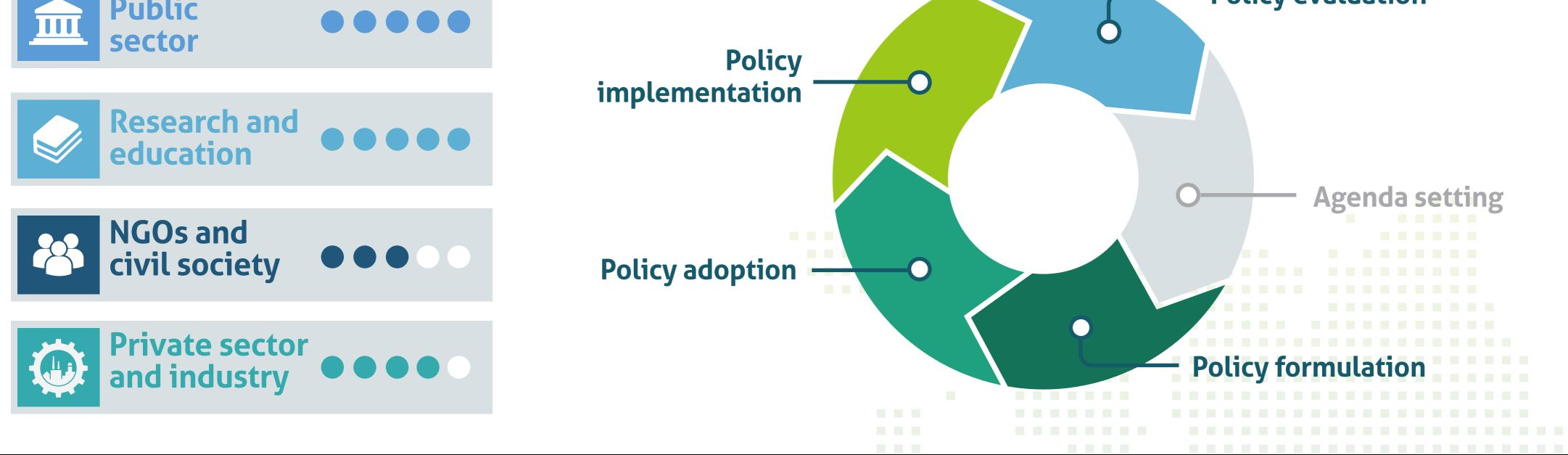
Evaluation of the policy implementation process of the MSP of Latvia and Coastal plan

Proposals for update of MSP of Latvia and Coastal Plan by uptake of enhanced knowledge on ecosystem services

Stakeholders

Stages of the cycle to be covered during the project







SELINA receives funding from the European Union's Horizon Europe research and innovation programme under grant agreement No 101060415. Views and opinions expressed are however those of the author(s) only and do not necessarily reflect those of the European Union or the European Commission. Neither the EU nor the EC can be held responsible for them.